What is an Environmental Assessment (EA)?

- A concise document that will identify and evaluate adverse environmental impacts of the Proposed Action, if any, for informed decision-making.
- Identifies the Proposed Action's purpose and need, as well as a reasonable range of conceivable alternatives.
- Describes mitigation measures, as necessary.
- A process that encourages public review and comment.

Examples of Environmental Resources Described and Evaluated in an EA:

- Wetlands
- Floodplains
- Biodiversity (wildlife, plants, and fish
- Threatened & Endangered Species
- Air Quality



	 Land Use 	• Trans
	 Environmental Justice 	• Cultu
ר)	 Socioeconomic Conditions 	Parks
	 Public Health & Safety 	 Solid
	 Noise & Vibration 	• Gree



sportation ural Resources s and Recreation & Hazardous Waste enhouse Gases/Climate Change

Environmental Assessment (EA) Process and Schedule

Public Workshop #1

Purpose and Need / Alternatives Development

Public Workshop #2

EA Preparation

EA Circulation and Public Review

FONSI Issued

Construction Begins

Project Completion

Offers an opportunity for the public to discuss and provide input on the Proposed Action early in the EA process.

Defines why the Proposed Action is needed and what it is expected to accomplish, as well as a reasonable range of conceivable alternatives.

Offers an opportunity for the public to discuss and provide input on the Proposed Action midway through the EA process.

The Proposed Action's potential environmental impacts are identified and evaluated.

The EA is made available for public review and comment.

If the EA determines the Proposed Action will not have a significant adverse effect on the environment, a Finding of No Significant Impact (FONSI) is issued and the EA process concludes.

The Proposed Action enters the construction period.

The Proposed Action is operational/put into service.





Source:: RIDOT, RIGIS, City of Newport, VHB

<u>Legend</u>

- ---- Municipal Boundary
- Neighborhood Boundary ____
- Parks and Open Spaces
 - Noise Measurement Locations

Community Facilities by Type

- Child Day Care Services Community Health **Educational Facility**

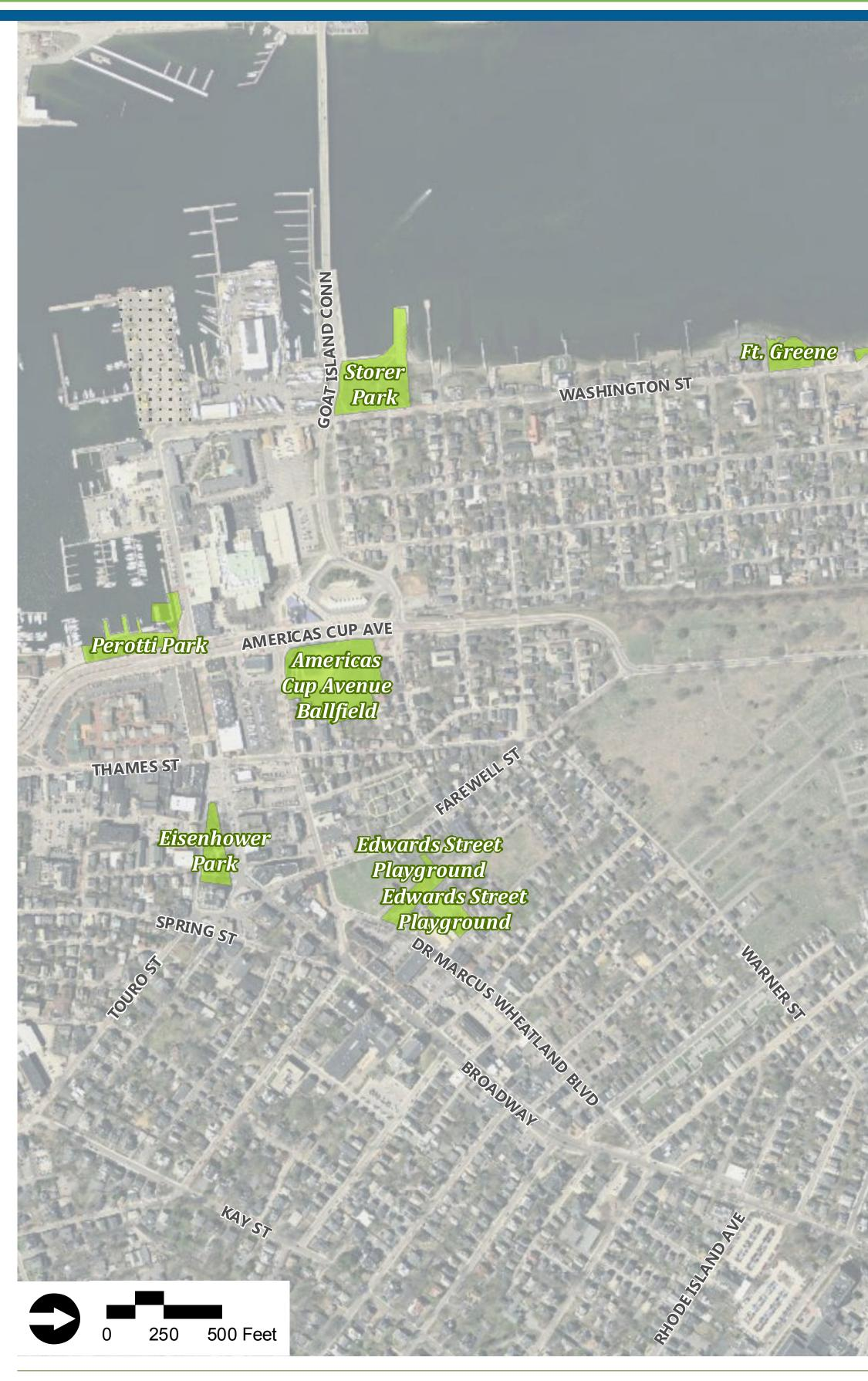
Newport, Rhode Island

Fire Protection Multi-Purpose Community Center Police Protection





Community Facilities and Noise Measurement Locations



Source:: RIDOT, RIGIS

<u>Legend</u>

- ---- Municipal Boundary
- State Conservation Area
 - Local Conservation Area

Newport, Rhode Island



THIRD ST

Third Street Lot

Dog Park

HALSEY ST

RD

FUS

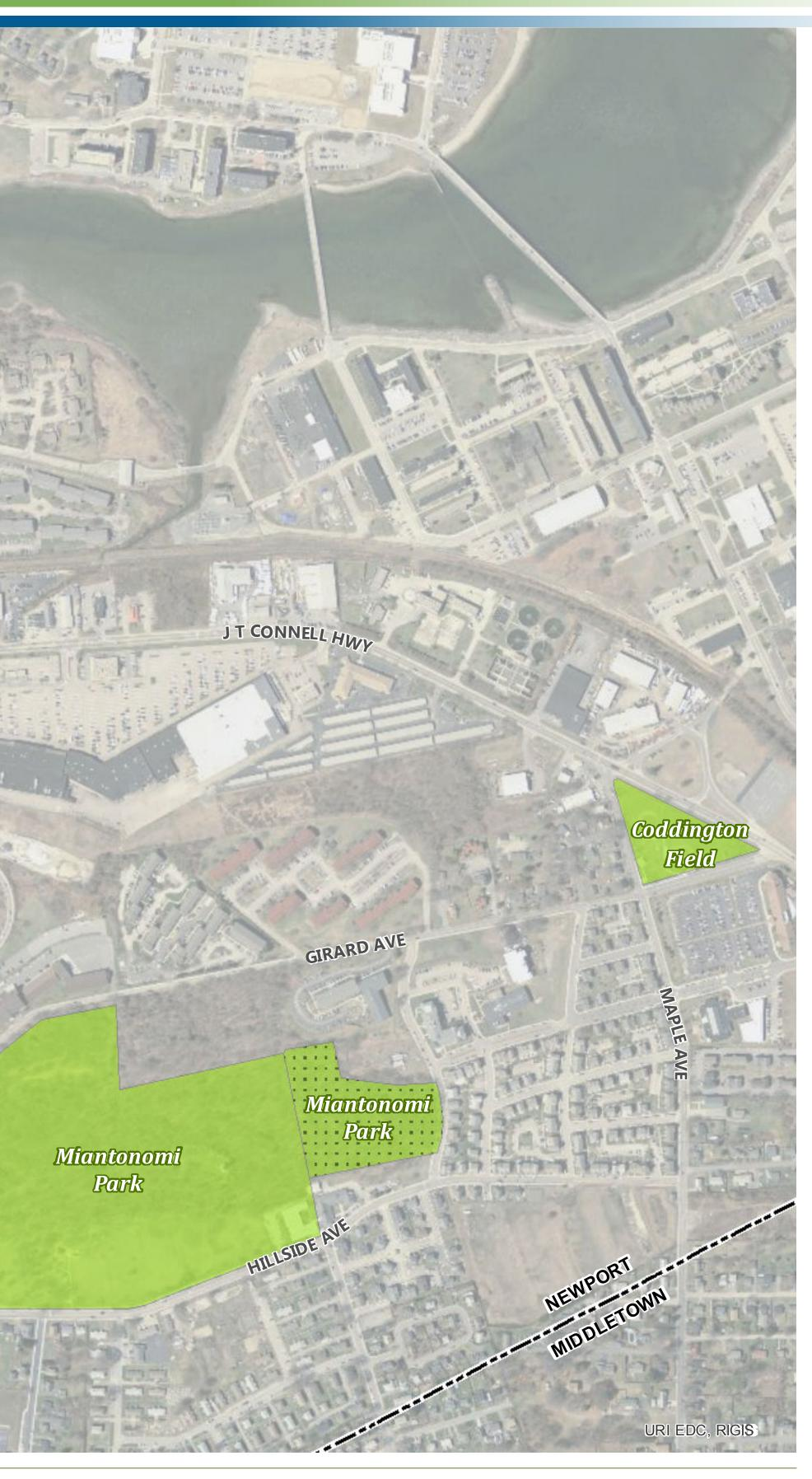
ADMIR

Van Zandt Field

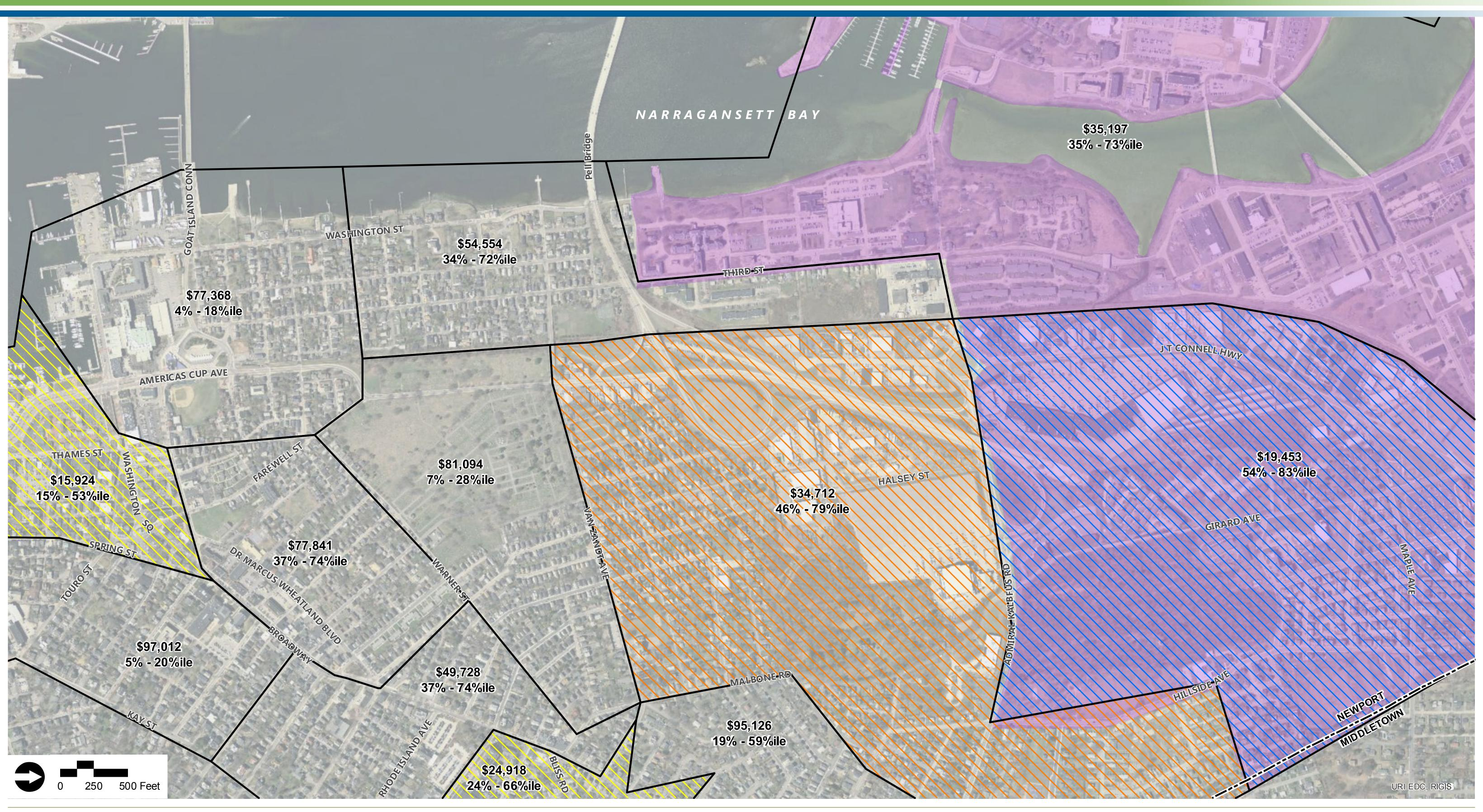
> Coggeshall School Playground

> > MALBONE RD





Conservation Areas



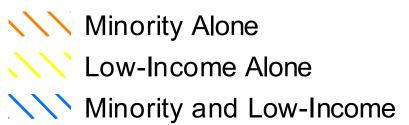
Source:: RIDOT, RIGIS, US Census, 2011-2015 American Community Survey Data

<u>Legend</u>

Census Block Group Boundary

Census Block Group Information

\$34,712 - Median Household Income **46% - 79%ile** - Minority Percentage - Minority State Percentile



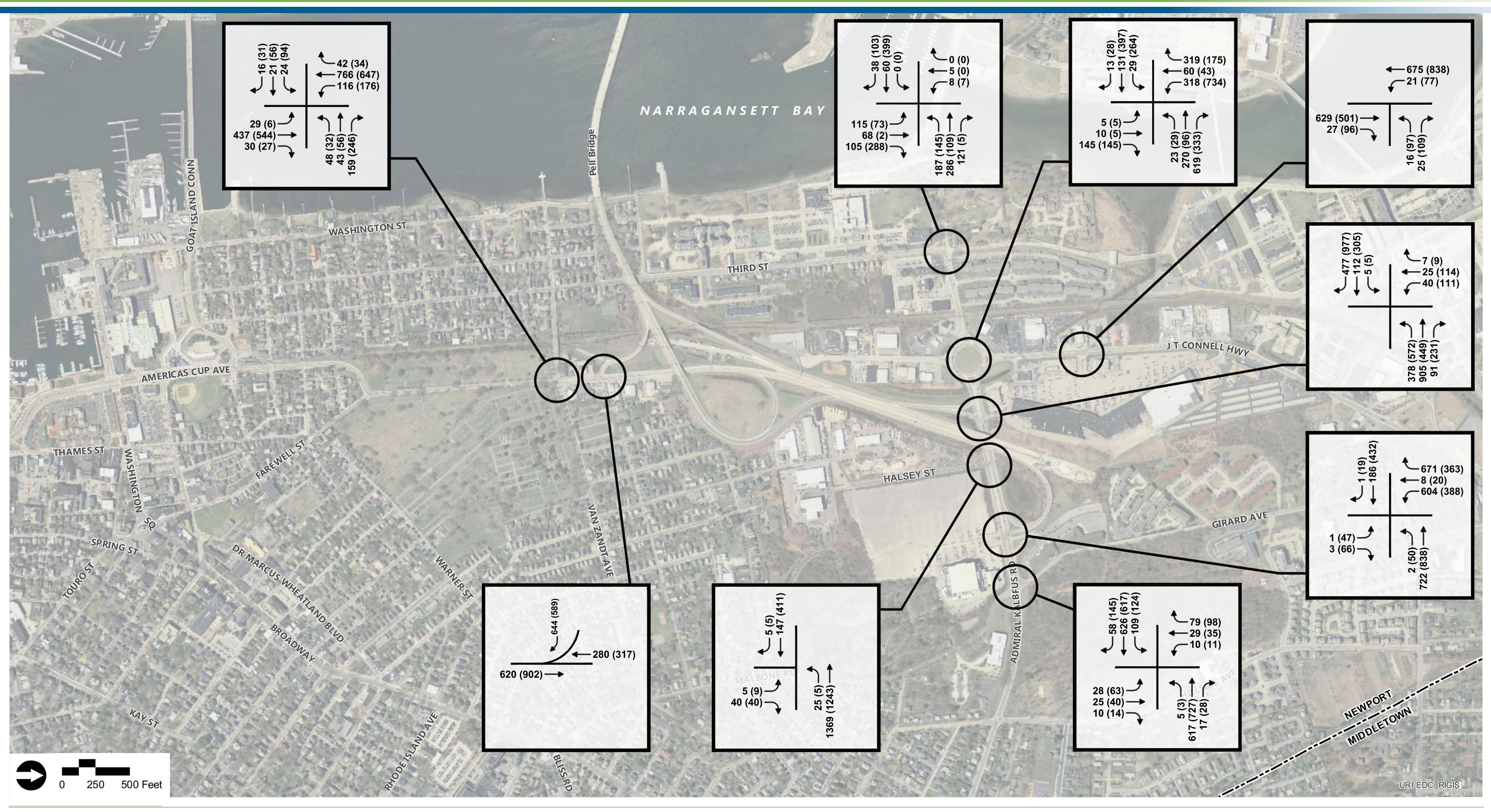
Newport, Rhode Island

Environmental Justice Criteria Met

Environmental Justice Area (RIDEM) ---- Municipal Boundary



Environmental Justice



Source:: RIDOT, RIGIS

<u>Legend</u>

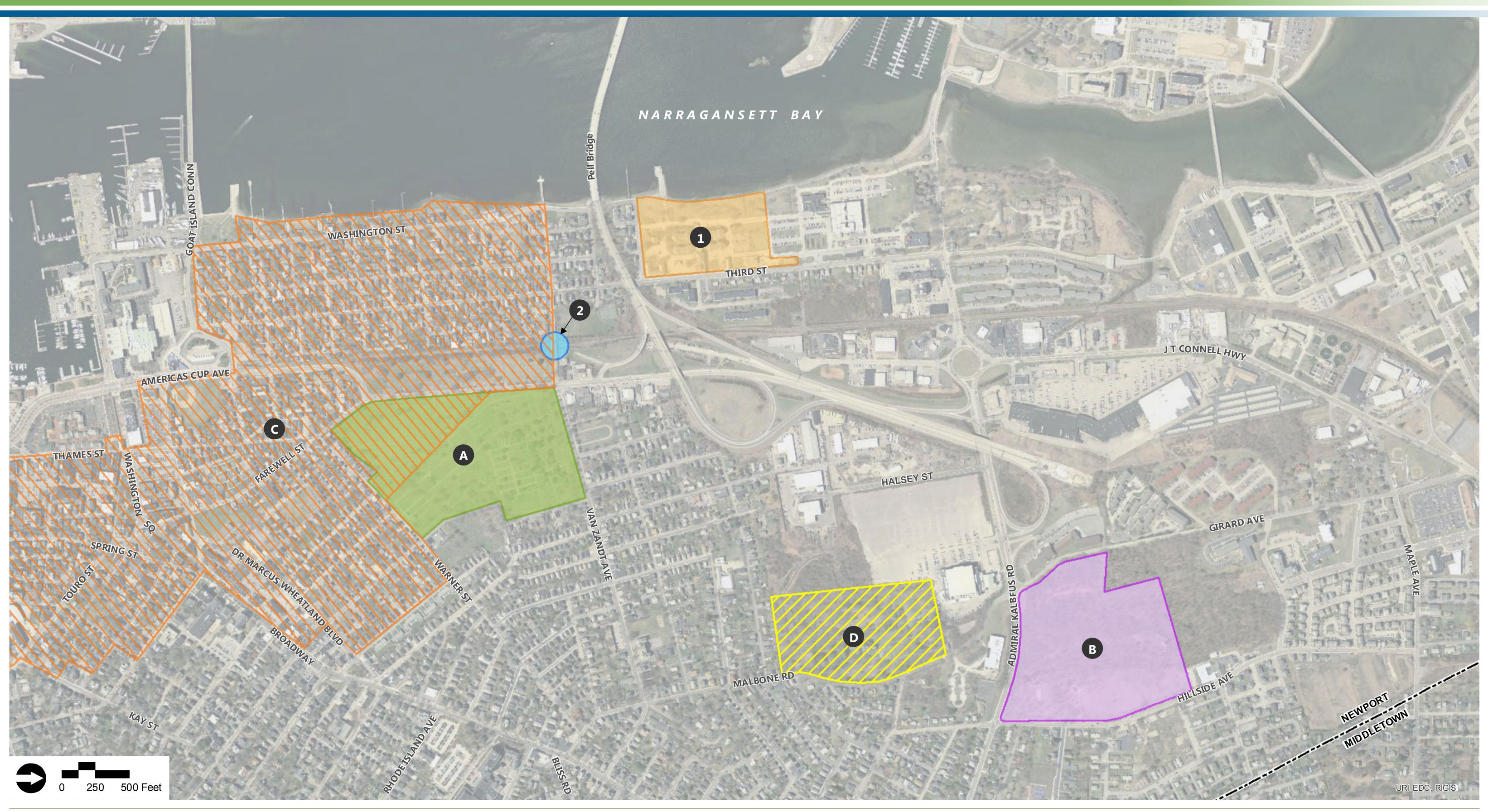
---- Municipal Boundary

25 (50) Evening Volume Morning Volume

Newport, Rhode Island

Existing Conditions Peak Hour Traffic Volumes





Source:: RIDOT, RIGIS, National Register of Historic Places Database (NRHP Database), Historic American Building Survey (HABS)

<u>Legend</u>

Historic Properties Listed in the National Register

- Common Burying Ground and Island Cemetery (NRIND) Α
- Miantonomi Memorial Park and WW1 Memorial Tower (NRIND) В
- Newport Historic District (NHL) С
- Malbone (NRIND & HABS) D



Newport, Rhode Island

Properties Found Eligible for Listing in the National Register

Third Street Naval Hospital Historic District (CDOE)

2 Van Zandt Avenue Historic RR Bridge (CDOE)

---- Municipal Boundary

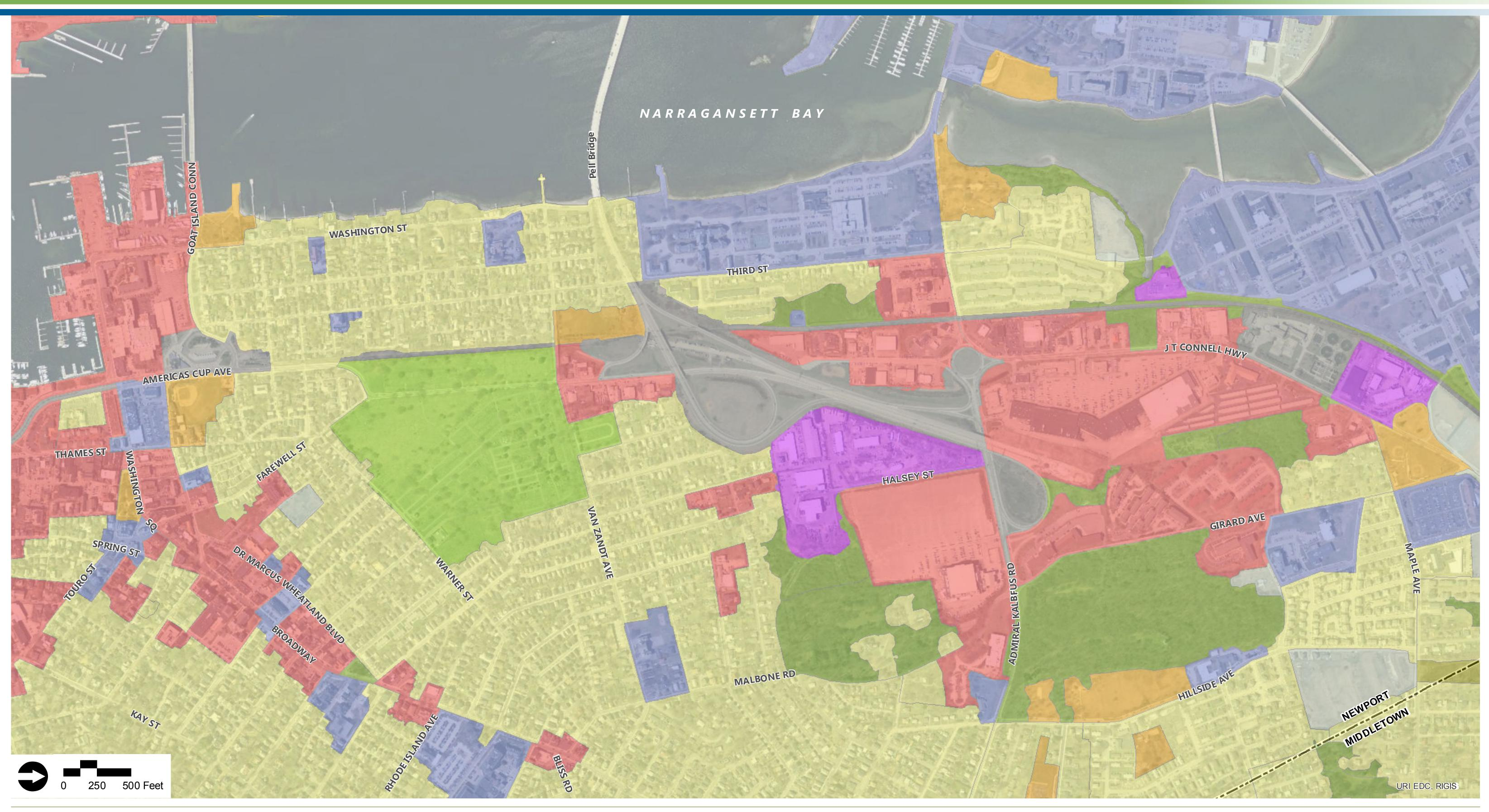
NRIND	National Register of Historic
NHL	National Historic Landmark
CDOE	Consensus Determination of
HABS	Historic American Building S



ic Places, Indivi

Historic Resources

of Eligibility Survey

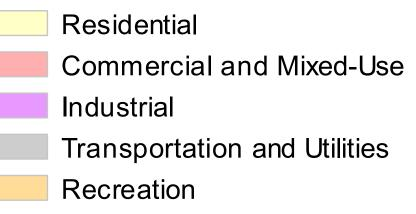


Sourc**e**:: RIDOT, RIGIS

<u>Legend</u>

---- Municipal Boundary



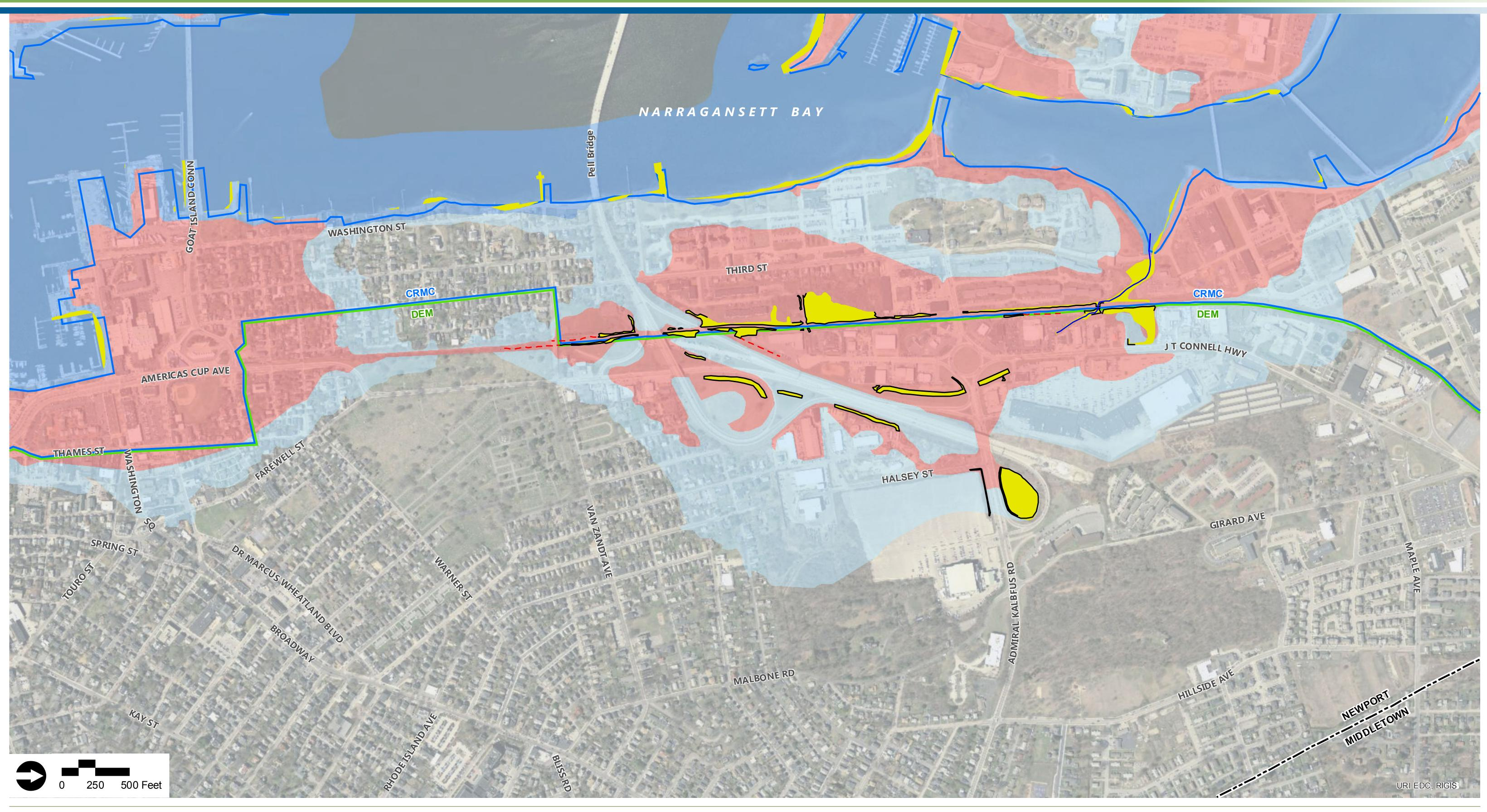




Newport, Rhode Island







Source:: RIDOT, RIGIS, VHB 2017 Field Investigation

<u>Legend</u>

---- Municipal Boundary

Delineated Wetlands

- Delineated Wetland Edge
- - Ditch/Area Subject to Storm Flowage
- Unnamed Stream Channel



Wetlands Jurisdiction

- Rhode Island Coastal Resources Management Council (CRMC)

Newport, Rhode Island

Flood Hazard Zone

Rhode Island Department of Environmental Management (DEM)

- AE: 1% Annual Chance Flood Zone
- VE: 1% Annual Chance Coastal Flood Zone with Velocity Hazard
- X: 0.2% Annual Chance Flood Zone



Wetlands and Waterways